

Cambridge International Examinations

Cambridge International Advanced Subsidiary and Advanced Level

GEOGRAPHY 9696/23


Paper 2 Advanced Physical Options INSERT

October/November 2016

1 hour 30 minutes

READ THESE INSTRUCTIONS FIRST

This Insert contains the Figure and all the Photographs referred to in the questions.

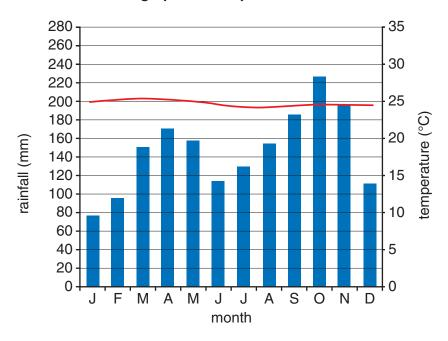


This document consists of 4 printed pages.



Fig. 1 for Question 1


Climate graph for a tropical environment



Yangambi, DR Congo (Latitude 0.76°N, annual rainfall: 1762 mm)

Photograph A for Question 4

Landforms of a stretch of coastline



Photograph B for Question 5

A warning sign related to tsunami



Photograph C for Question 7

A group of barchan sand dunes in a hot desert environment



Permission to reproduce items where third-party owned material protected by copyright is included has been sought and cleared where possible. Every reasonable effort has been made by the publisher (UCLES) to trace copyright holders, but if any items requiring clearance have unwittingly been included, the publisher will be pleased to make amends at the earliest possible opportunity.

To avoid the issue of disclosure of answer-related information to candidates, all copyright acknowledgements are reproduced online in the Cambridge International Examinations Copyright Acknowledgements Booklet. This is produced for each series of examinations and is freely available to download at www.cie.org.uk after the live examination series.

Cambridge International Examinations is part of the Cambridge Assessment Group. Cambridge Assessment is the brand name of University of Cambridge Local Examinations Syndicate (UCLES), which is itself a department of the University of Cambridge.

© UCLES 2016